

MINISTRY OF EDUCATION, SINGAPORE in collaboration with CAMBRIDGE ASSESSMENT INTERNATIONAL EDUCATION General Certificate of Education Ordinary Level

GEOGRAPHY 2279/01

Paper 1
SPECIMEN INSERT

For examination from 2024

1 hour 45 minutes

READ THESE INSTRUCTIONS FIRST

This Insert contains additional resources referred to in the questions.

This document consists of 6 printed pages.





© UCLES & MOE 2022 [Turn over

Fig. 1.1 for Question 1

The Gallop Extension, Singapore Botanic Gardens

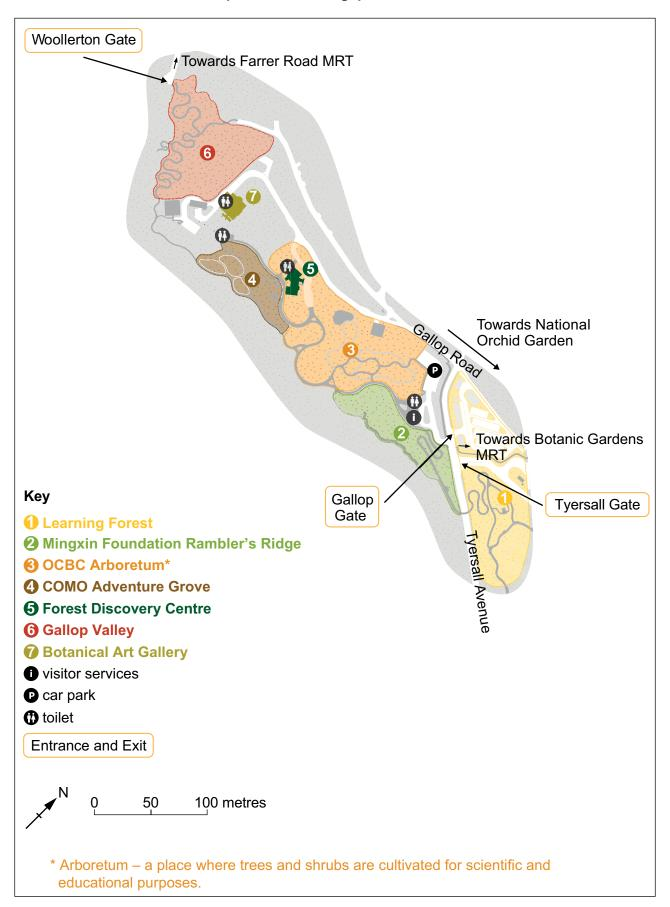
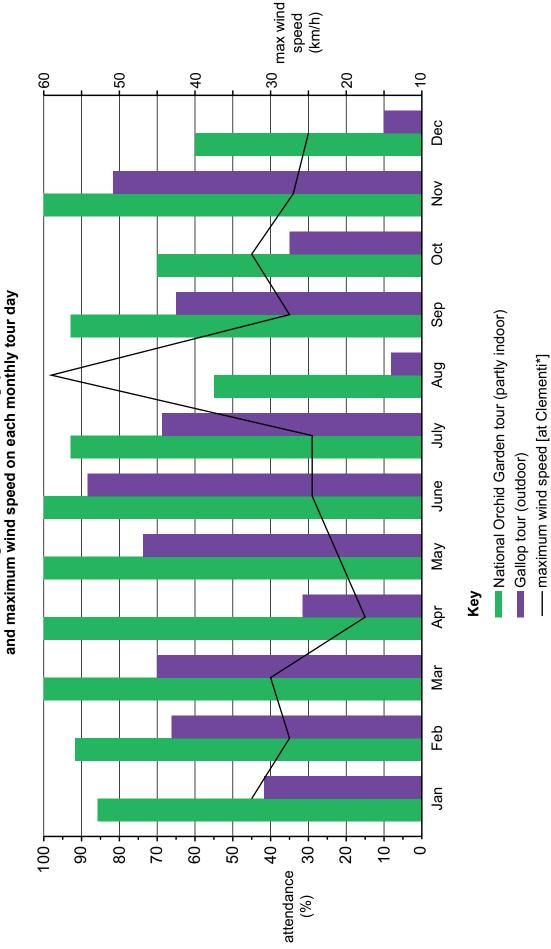


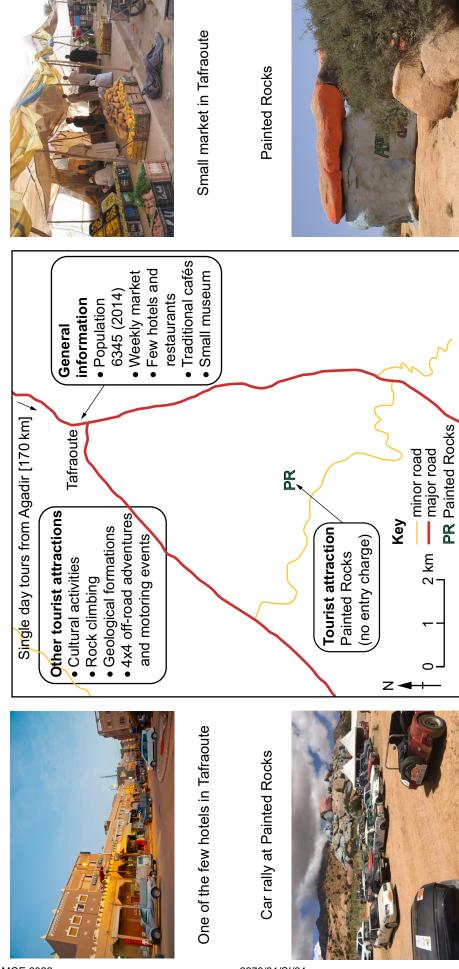
Fig. 1.2 for Question 1
Attendance for the two guided tours at the Singapore Botanic Gardens



* Clementi is 6 km to the west of the Singapore Botanic Gardens

Fig. 2.2 for Question 2

Tafraoute and its surrounding area



© UCLES & MOE 2022

2279/01/SI/24

Fig. 3.1 for Question 3

Countries most at risk from climate change

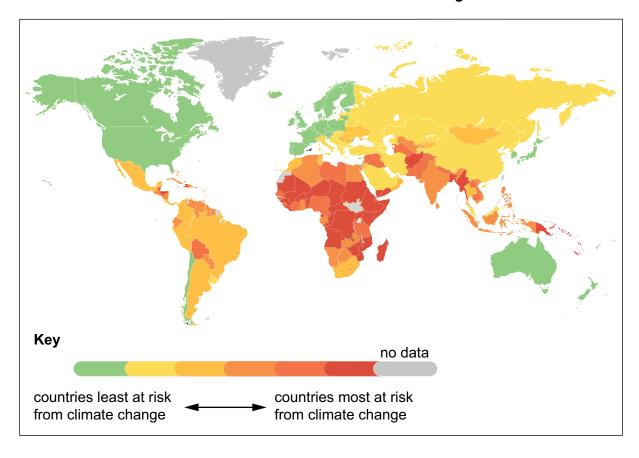
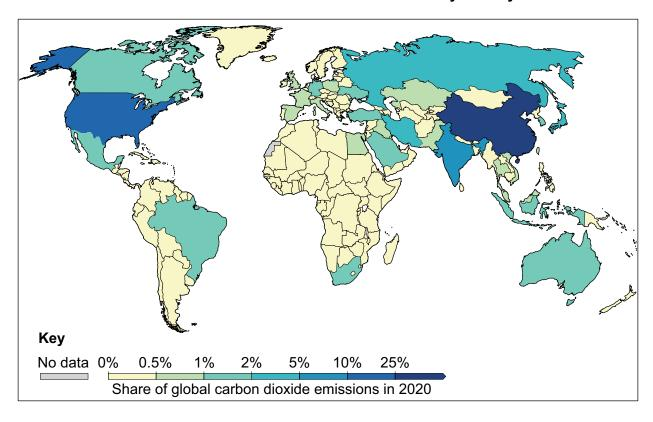


Fig. 3.2 for Question 3

Share of carbon dioxide emissions in 2020 by country



Copyright Acknowledgements:

Question 1 Fig. 1.1	© Map from Singapore Botanic Gardens; https://www.nparks.gov.sg/sbg/visit-us/maps-,-a-,-brochures
Question 1 Fig. 1.2	© Wind speed data; www.weather.gov.sg
Question 2 Table 2.1	© OECD data for household disposable income data; https://data.oecd.org/hha/household-disposable-income.htm
Question 2 Fig. 2.1	© OECD data for International tourist departures [S Korea]; https://stats.oecd.org/Index.aspx?ThemeTreeId=10&DatasetCode=touri sm_outbound
Question 2 Fig. 2.2	© Ref HT6F83; Peter Forsberg / Alamy Stock Photo; Place Moulay Rachid, Tafraout, Souss Massa region, Morocco; www.alamy.com
Question 2 Fig. 2.2	© Nadia Doghmi; Car rally photo; https://www.google.co.uk/maps/place/Les+Roches+Peintes/@29.672336,-8.9728565,3a,81.7y,90t/data=!3m8!1e2!3m6!1sAF1QipOEgtrqTNHkZIYlcVa5vTsbQC81llbQsCOq8!2e10!3e12!6shttps:%2F%2Flh5.googleusercontent.com%2Fp%2FAF1QipOEgtrqTNHkZIYlcVa5vTsbQC81llbQsCOq8%3Dw203-h152-k-no!7i960!8i720!4m5!3m4!1s0xdb6b078ae9bdfb3:0x689aec6672f92ebd!8m2!3d29.672336!4d-8.9728565
Question 2 Fig. 2.2	J F Brake © UCLES

Question 2 Fig. 2.2 J F Brake © UCLES

@ Andrea D. Steffen; These Maps Show Which Countries Could Survive Climate Change; Intelligent Living; https://www. Question 3 Fig. 3.1

intelligentliving.co/maps-countries-survive-climate-change/

Question 3 Fig. 3.2 @ Annual share of global CO2 emssions, 2020 map; https://ourworldindata.org/co2-emissions; CC BY; https://creativecommons.org/ licenses/by/4.0/deed.en US

Permission to reproduce items where third-party owned material protected by copyright is included has been sought and cleared where possible. Every reasonable effort has been made by the publisher (UCLES) to trace copyright holders, but if any items requiring clearance have unwittingly been included, the publisher will be pleased to make amends at the earliest possible opportunity.

Cambridge Assessment International Education is part of Cambridge Assessment. Cambridge Assessment is the brand name of the University of Cambridge Local Examinations Syndicate (UCLES), which is a department of the University of Cambridge.